

Office of Science



INV14A-02 - Artificial Intelligence for Exploring Climate Change Mitigation Strategies and Advancing Earth System Prediction

Forrest M. Hoffman^{1,2}, Jitendra Kumar¹, Zachary L. Langford¹, V. Shashank Konduri³, Auroop R. Ganguly⁴, Cheng-En Yang², Nathan Collier¹, Min Xu¹, William W. Hargrove⁵, Nicki L. Hickmon⁶, Scott M. Collis⁶, Charuleka Varadharajan⁷, and Haruko Wainwright⁷

December 12, 2022

¹Oak Ridge National Laboratory, Oak Ridge, TN, USA
 ²University of Tennessee, Knoxville, TN, USA
 ³National Ecological Observatory Network, Boulder, CO, USA
 ⁴Northeastern University, Boston, MA, USA
 ⁵US Department of Agriculture - Forest Service, Asheville, NC, USA
 ⁶Argonne National Laboratory, Lemont, IL, USA
 ⁷Lawrence Berkeley National Laboratory, Berkeley, CA, USA



Introduction

- Observations of the Earth system are increasing in spatial resolution and temporal frequency, and will grow exponentially over the next 5–10 years
- With Exascale computing, simulation output is growing even faster, outpacing our ability to analyze, interpret and evaluate model results
- Explosive data growth and the promise of discovery through data-driven modeling necessitate new methods for feature extraction, change/anomaly detection, data assimilation, simulation, and analysis



Frontier at Oak Ridge National Laboratory is the #1 fastest supercomputer on the <u>TOP500</u> List and the first supercomputer to break the exaflop barrier (May 30, 2022).



Multivariate Geographic Clustering

- Ecoregions have traditionally been created by experts
- Our approach has been to objectively create ecoregions using continuous continental-scale data and clustering
- We developed a highly scalable *k*-means cluster analysis code that uses distributed memory parallelism
- Originally developed on a 486/Pentium cluster, the code now runs on the largest hybrid CPU/GPU architectures on Earth

Hargrove, W. W., F. M. Hoffman, and T. Sterling (2001), The Do-It-Yourself Supercomputer, *Sci. Am.*, 265(2):72–79,

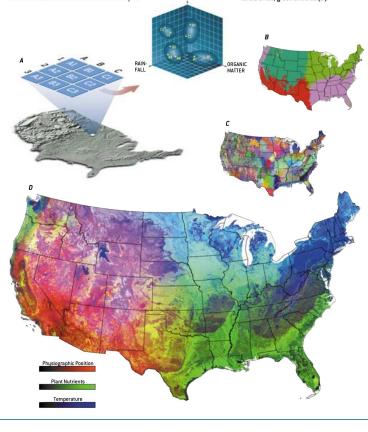
https://www.scientificamerican.com/article/the-do-it-yourself-superc/

MAKING MAPS WITH THE STONE SOUPERCOMPUTER

TO DRAW A MAP of the ecoregions in the continental U.S., the Stone SouperComputer compared 25 environmental characteristics of 7.8 million one-square-kilometer cells. As a simple example, consider the classification of nine cells based on only three characteristics [temperature, rainfall and organic matter in the soil]. Illustration A shows how the PC cluster would plot TEMPE

76 SCIENTIFIC AMERICAN

tone the cells in a three-dimensional data space and group them into four f7.8 ecoregions. The four-region map divides the U.S. into recognizable sider zones (*illustration B*), a map dividing the country into 1,000 ecoregions provides far more detail (*C*). Another approach is to represent three composite characteristics with varying TEMPERATURE levels of red, green and blue (*D*).



Copyright 2001 Scientific American, Inc.

AUGUST 2001



New Analysis Reveals Representativeness of the AmeriFlux Network

PAGES 529, 535

The AmeriFlux network of eddy flux covariance towers was established to quantify variation in carbon dioxide and water vapor exchange between terrestrial ecosystems and the atmos-

BY WILLIAM W. HARGROVE, FORREST M. HOFFMAN, AND BEVERLY E. LAW phere, and to understand the underlying mechanisms responsible for observed fluxes and carbon pook. The network is primarily funded by the U.S. Department of Energy, NASA, the National Oceanic and Atmospheric Administration, and the National Science Foundation. Similar regional networks elsewhere in the world—for example, CarboEurope, AsiaPlux, OzPlux, and Pluxnet Canada—participate in

carbon observation network within the North American Carbon Program (NACP). The NACP seeks to provide long-term, mechanistically detailed, sphially resolved carbon fluxes across both of these roles, the AmeriFlux network should be ecologically representative of the environments contained within the geographic isboundaries of the program. A new ecoregionno, scale analysis of the existing AmeriFlux network reveals that, while central continental and flux towes are needed to expresent activonmental flux towes are needed to expresent activonmental

VOLUME 84 NUMBER 48 2 DECEMBER 2003

synthesis activities across larger geographic

areas [Baldocchi et al., 2001; Law et al., 2002] The existing AmeriFlux network will also

form a backbone of "Tier 4" intensive measurement sites as one component of a fourtiered

PAGES 529-544

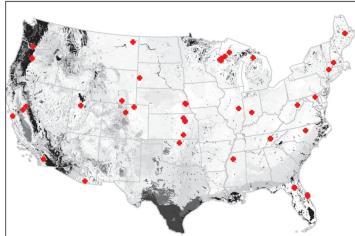


Fig. 1. The representativeness of an existing spatial array of sample locations or study sites—for example, the AmeriFlux network of carbon dioxide eddy flux covariance towers—can be mapped relative to a set of quantitative ecoregions, suggesting locations for additional samples or sites. Distance in data space to the closest ecoregion containing a site quantifies how well an existing network represents each ecoregion in the map. Environments in darker ecoregions are poorly represented by this network.

Network Representativeness

- The *n*-dimensional space formed by the data layers offers a natural framework for estimating representativeness of individual sampling sites
 - The Euclidean distance between individual sites in data space is a metric of similarity or dissimilarity
- Representativeness across multiple sampling sites can be combined to produce a map of network representativeness

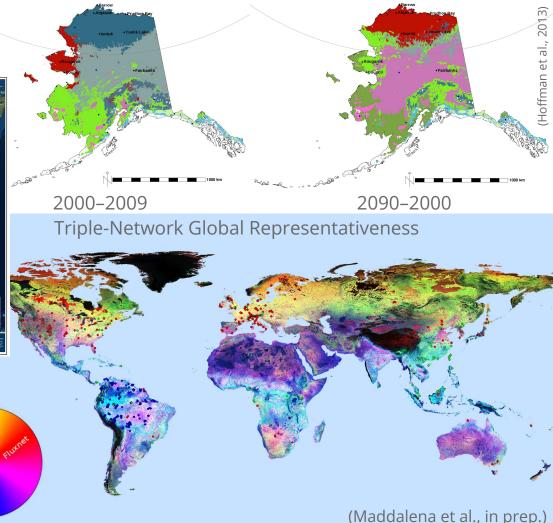
Hargrove, W. W., and F. M. Hoffman (2003), New Analysis Reveals Representativeness of the AmeriFlux Network, *Eos Trans. AGU*, 84(48):529, 535, doi:<u>10.1029/2003EO480001</u>.

Sampling Network Design



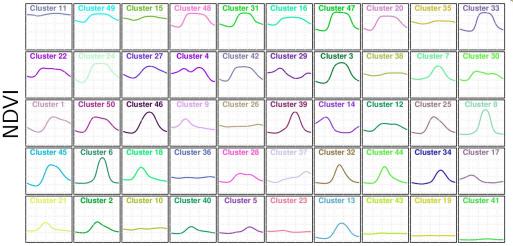
NSF's NEON Sampling Domains

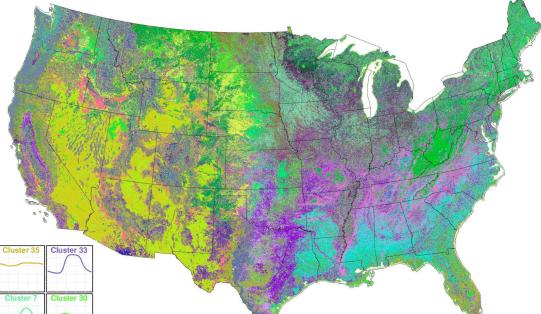
Gridded data from satellite and airborne remote sensing, models, and synthesis products can be combined to design optimal sampling networks and understand representativeness as it evolves through time



50 Phenoregions for year 2012 (Random Colors)

250m MODIS NDVI Every 8 days (46 images/year) Clustered from year 2000 to present



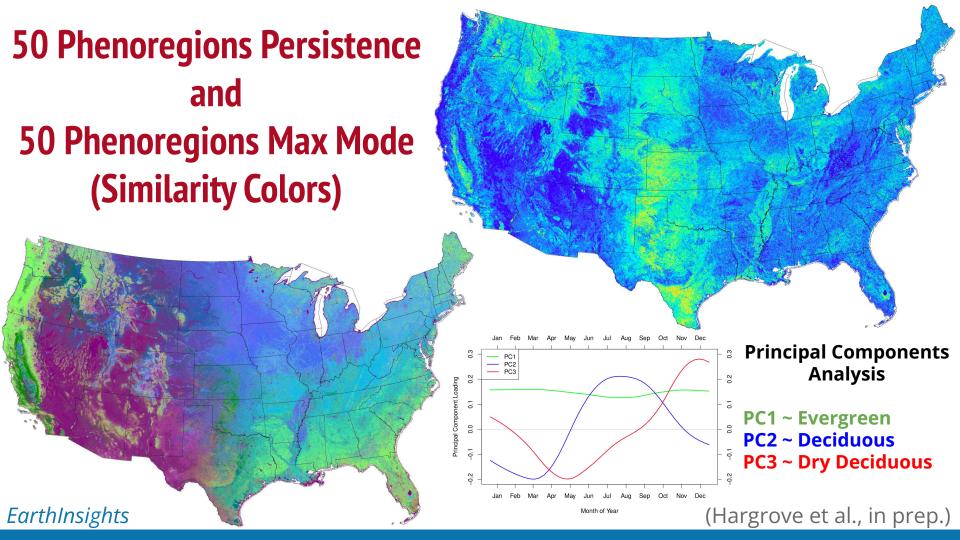


50 Phenoregion Prototypes (Random Colors)

(Hargrove et al., in prep.)

EarthInsights

day of year



GSMNP: Spatial distribution of the 30 vegetation clusters across the national park

Extracted canopy height and structure from airborne LiDAR



(Kumar et al., in prep.)

10

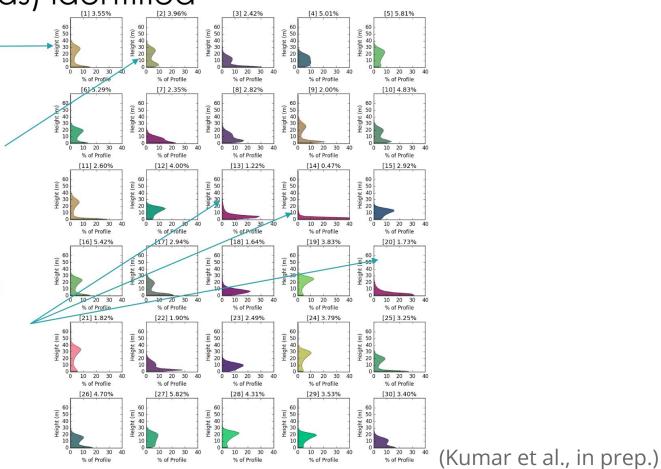
10 km

GSMNP: 30 representative vertical structures (cluster centroids) identified

tall forests with low understory vegetation

forests with slightly lower mean height with dense understory vegetation

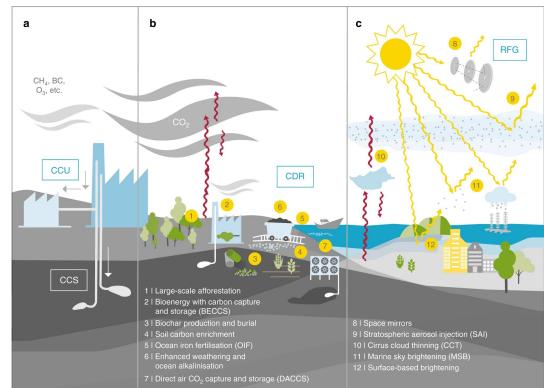
low height grasslands and heath balds that are small in area but distinct landscape type



EarthInsights

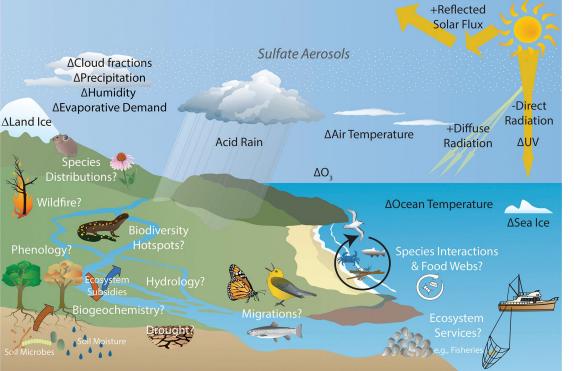
Climate Change Mitigation through Climate Intervention

- The increasing severity of extreme events and wildfire is threatening utilities, built infrastructure, and economic & national security
- Loss of life and property is motivating consideration of *climate intervention* or *geoengineering*
- In addition to *carbon dioxide removal (CDR)* through *direct air capture (DAC)* and other means, interest is growing in reducing or stabilizing Earth's surface temperature
- Solar radiation management (SRM) is an approach to partially reduce warming, and *stratospheric aerosol intervention (SAI)* by injecting sulfur into the lower stratosphere is considered the most feasible scheme



A wide variety of natural solutions and geoengineering techniques are proposed for mitigating the effects of climate change. Adopted from Lawrence et al. (2018).

Potential Ecological Impacts of Climate Intervention



Although some effects of SRM with SAI on climate are known from certain SAI scenarios, the effects of SAI on ecological systems are largely unknown. Adopted from Zarnetske et al. (2021).

- While climate research has focused on predicted climate effects of SRM, few studies have investigated impacts that SRM would have on ecological systems
- Impacts and risks posed by SRM would vary by implementation scenario, anthropogenic climate effects, geographic region, and by ecosystem, community, population, and organism
- A transdisciplinary approach is essential, and new modeling paradigms are required, to represent complex interactions across Earth system components, scales, and ecological systems

Climate Intervention Research

A 2021 report from the National Academies of Sciences, Engineering, and Medicine (NASEM) concludes **a strategic investment in research is needed** to advance policymakers' understanding of climate response options.

The US should develop a transdisciplinary research program, in collaboration with other nations, to advance understanding of solar geoengineering's technical feasibility and effectiveness, possible impacts on society and the environment, and social dimensions such as public perceptions, political and economic dynamics, and ethical and equity considerations.

The National Academies of SCIENCES • ENGINEERING • MEDICINE

CONSENSUS STUDY REPORT

Reflecting Sunlight

Recommendations for Solar Geoengineering Research and Research Governance

Geoengineering Increases the Global Land Carbon Sink

Objective: To examine stratospheric aerosol intervention (SAI) impacts on plant productivity and terrestrial biogeochemistry.

Approach: Analyze and compare simulation results from the Stratospheric Aerosol Geoengineering Large Ensemble (GLENS) project from 2010 to 2097 under RCP8.5 with and without SAI.

Results/Impacts: In this scenario, SAI causes terrestrial ecosystems to store an additional 79 Pg C globally as a result of lower ecosystem respiration and diminished disturbance effects by the end of the 21st century, yielding as much as a 4% reduction in atmospheric CO₂ mole fraction that progressively reduces the SAI effort required to stabilize surface temperature.

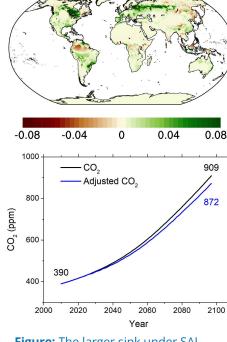
Yang, C.-E., F. M. Hoffman, D. M. Ricciuto, S. Tilmes, L. Xia, D. G. MacMartin, B. Kravitz, J. H. Richter, M. Mills, and J. S. Fu (2020), Assessing Terrestrial Biogeochemical Feedbacks in a Strategically Geoengineered Climate, *Environ. Res. Lett.*, doi:<u>10.1088/1748-9326/abacf7</u>.











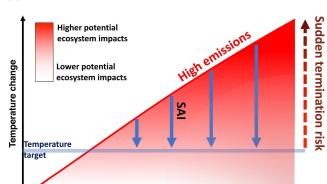
PaC

Figure: The larger sink under SAI increased land C storage by 79 Pg C by 2097, which would reduce the projected atmospheric CO₂ level.



Exploring Feedbacks of SAI

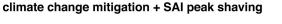
- To fill research gaps in understanding Earth system feedbacks of SAI on ecosystems, we are conducting a series of increasingly complex geoengineering simulations with DOE's Energy Exascale Earth System Model (E3SM)
- Simulations will mimic effects of CDR, SAI, and CDR plus SAI
- Start with SSP5-3.4-OS mid-range overshoot CO₂ trajectory from CMIP6, which prescribes a drawdown of CO₂
- Global surface temperatures will rise by >2.5°C around 2040, above B the 2°C threshold that may induce irreversible impacts
- Next, introduce SAI to simultaneously cool the surface until drawdown is sufficient to assure < 2°C warming, called temperature "peak shaving"
- To quantify feedbacks from reducing, not increasing, atmospheric
 CO₂, but may not capture all the as yet unobserved processes

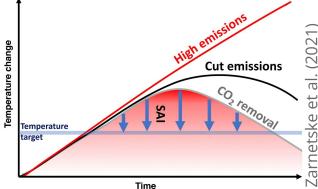


Time

no climate change mitigation + SAI deployment

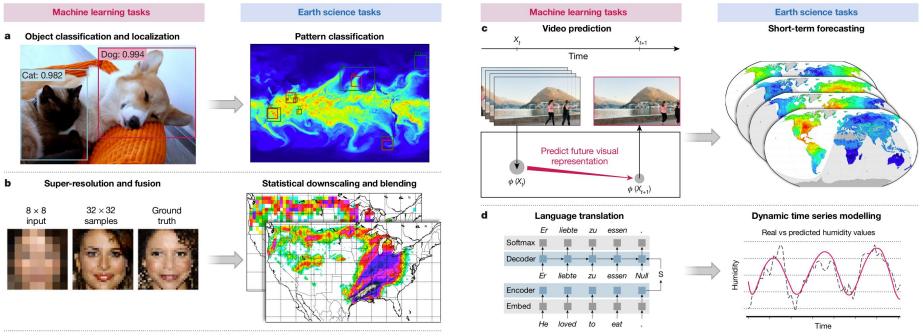
Α





Leveraging Advances in Machine Learning for Earth Sciences

Existing machine learning techniques can improve understanding of biospheric processes and representation in Earth system models



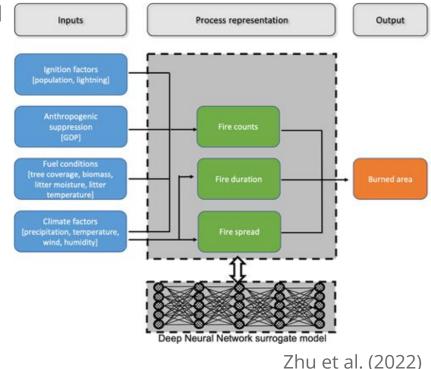
Machine Learning for Understanding Biospheric Processes

- Widening adoption of deep neural networks and growth of climate data are fueling interest in AI/ML for use in weather and climate and Earth system models
- ML potential is high for improving predictability when (1) *sufficient data are available for process representations* and (2) *process representations are computationally expensive*
- Example methods for improving ELM capabilities by exploring ML and information theory approaches:
 - Soil organic carbon & radiocarbon
 - Wildfire
 - Methane emissions
 - Ecohydrology
- All of these applications involve unresolved, subgrid-scale processes that strongly influence results at the largest scales



Hybrid Modeling of Wildfire Activities

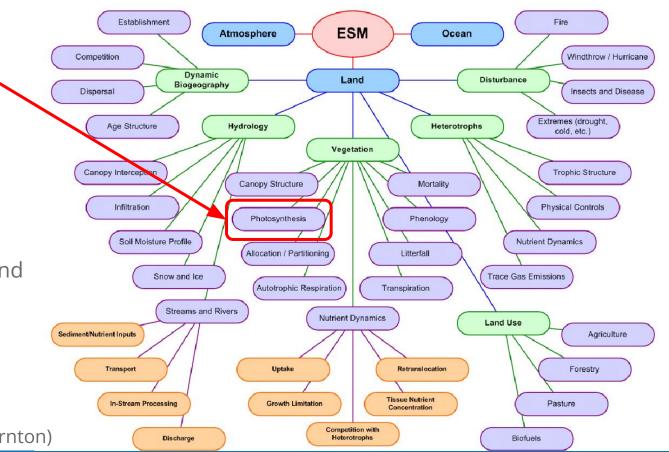
- Improve model simulations of wildfire processes, including ignition, fire duration, and spread rate with Deep Neural Network models
- Improve simulated wildfire emissions and their impacts on atmospheric properties, including aerosols, greenhouse gases, phosphorus transport, and pollutants
- Improve the projection of near-future and long-term dynamics of wildfire activities
- Accelerate E3SM coupled land-atmosphere modeling activities for wildfire research
- Explore online ML training/validation strategy for E3SM coupled model simulations



Hybrid ML/Process-based Modeling for Terrestrial Modeling

In the hierarchy of land model processes, we start with the **photosynthesis** parameterization because

- Multiple hypotheses
- Many leaf-level measurements
- Most computationally intensive part of the land model



(Figure from P. E. Thornton)

Hybrid ML/Process-based Modeling for Terrestrial Modeling

Individual processes can be represented in a multi-hypothesis approach, and ML provides an opportunities for (1) a model surrogate module or (2) a data-derived module that can be further explored or used to calibrate other hypotheses, when sufficient data are available.

(Fisher and Koven, 2020)

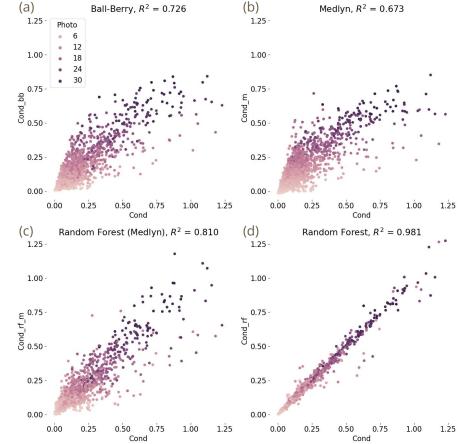
Canopy Snow Physics Canopy Rad. Turbulence Transfer Aging Chemistry Phase Change Canopy Structure Watershed **Plant Physiology** and Hydrology Community \leftrightarrow Lateral Soil Physics Assembly Leaf Allometry Flow Photosynthesis Hydrology Respiration Stomatal Cond Î Phenology Infiltration Disturbance C Storage Assimilation River Growth Vertical Transp Fire Transpiration Transport issue Nutrient **BVOCs** Turnover Stoichiometry Water Retent. Wind Managemen -> Morphology Permeability Interception Optical Forestry Biogeochem & Evaporation Properties \leftrightarrow Phase Change Pest Land Cover Thermal Stem Change **D**vnamics Xylem Respiration Allometry Drought All Processes Transport epresented via a C Storage Growth \$ Multi-Hypothesis Soil Biogeochem Human Approach, e.g.; Tissue Nutrien Turnover Decomposition Drivers Stoichiometry Stomatal Cond. 1 1 Mineralisation Ball-Berry Roots Agriculture Immobilization Water Uptake Medlyn Respiration Allometry Plant Hydraulics Microbial Ecol Fertilizer Nutrient Uptake A New Hypothesis C Storage Growth Harvest Redox Machine Learning **Xylem Tissue Nutrient** Turnover Stub Model Transport Irrigation Stoichiometry (e.g., fixed Vertical conductance) Transport Recruitment Mortality Seed Production & Leaching Urban Environment

(a) Process Schematic of a Possible Full-Complexity Configuration of a Land Surface Model

Hybrid Modeling of Photosynthesis and Ecohydrology

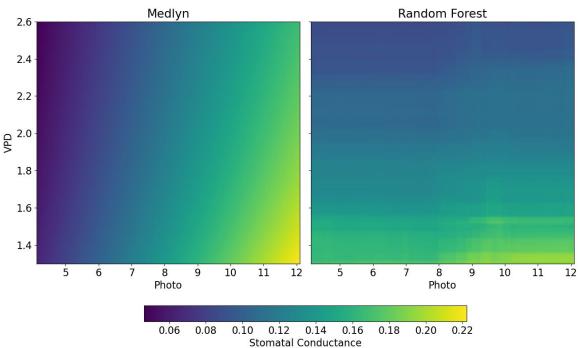
- Significant leaf-level data may be used to train ML parameterizations to **improve** accuracy and computational performance
- Estimated stomatal conductance vs. measured stomatal conductance for (a) Ball-Berry, (b) Medlyn, (c) Random forest (with Medlyn inputs), and (d) Random forest with all inputs from Lin et al. (2015)
- Inputs to the Medlyn parameterization are leaf-level CO₂, photosynthesis, and vapor pressure deficit
- Random forest trained on these three inputs
 (c) performs slightly better than Medlyn
- Random forest trained on more variables (d) achieves an R² of 0.98

(Massoud, Collier, et al. in prep)



Hybrid Modeling of Photosynthesis and Ecohydrology

- Most process-based or empirical formulations are continuous
- But ML formulations may exhibit discontinuities in the multi-dimensional space of inputs because of out-of-sample data or artifacts of sampling or precision
- For example, we can see such discontinuities at right for Random Forest in the VPD vs. photosynthesis heat map for stomatal conductance
- These discontinuities are likely to have numerical consequences when attempting to couple a ML parameterization into a hybrid empirical / ML Earth system model



(Massoud, Collier, et al. in prep)



ARTIFICIAL INTELLIGENCE FOR EARTH SYSTEM PREDICTABILITY (AI4ESP): CHALLENGES AND OPPORTUNITIES

FORREST M. HOFFMAN Oak Ridge National Laboratory CHARULEKA VARADHARAJANNIGHARUKO WAINWRIGHTSCLawrence Berkeley NationalArgLaboratorySC

NICKI L. HICKMON SCOTT M. COLLIS Argonne National Laboratory



https://ai4esp.org/

https://ai4esp.slack.com/

AI4ESP

Artificial Intelligence for Earth System Predictability

A multi-lab initiative working with the Earth and Environmental Systems Science Division (EESSD) of the Office of Biological and Environmental Research (BER) to develop a new paradigm for Earth system predictability focused on enabling artificial intelligence across field, lab, modeling, and analysis activities.

White papers were solicited for development and application of AI methods in areas relevant to EESSD research with an emphasis on quantifying and improving Earth system predictability, particularly related to the integrative water cycle and extreme events.

How can DOE directly leverage artificial intelligence (AI) to engineer a substantial (paradigm-changing) improvement in Earth System Predictability?

156 white papers were received and read to plan the organization of the **AI4ESP Workshop on Oct 25–Dec 3, 2021**



Earth System Predictability Sessions

- Atmospheric Modeling
- Land Modeling
- Human Systems & Dynamics
- Hydrology
- Watershed Science
- Ecohydrology
- Aerosols & Clouds
- Climate Variability & Extremes
- Coastal Dynamics, Oceans & Ice

Cross-Cut Sessions

- Data Acquisition
- Neural Networks
- Surrogate models and emulators
- Knowledge-Informed Machine Learning
- Hybrid Modeling
- Explainable/Interpretable/Trustworthy AI
- Knowledge Discovery & Statistical Learning
- Al Architectures and Co-design

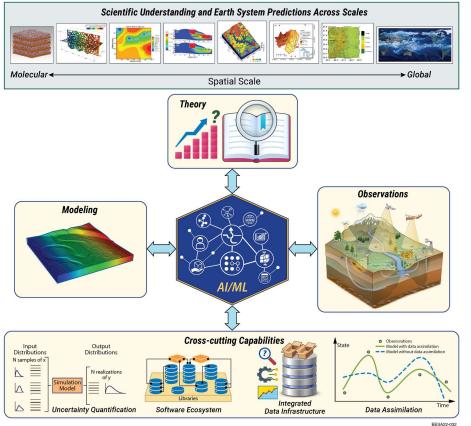
Workshop Report

- Posted on ai4esp.org
- Executive Summary
- Long summary
- Earth science chapters
- Computational science chapters

AMS Special Collection

• Open submissions for new <u>AI for the</u> <u>Earth Systems</u> journal







Overview of priorities emerging from the AI4ESP workshop across 3 key themes.

These priorities will help address major challenges for Earth system predictability

Earth Science Priorities

- New observations
- Al-ready data products
- Data-driven and hybrid models
- Analytical approaches
- Uncertainty quantification, model parametrization & calibration

To Tackle Challenges

- Significant data gaps
- Scaling and heterogeneity
- Extreme events
- Representation of human activities
- Knowledge discovery
- Accurate high-resolution predictions with low bias, uncertainty
- Providing actionable, timely information for decision making

Computational Science Priorities

- Hybrid models
- Fundamental math and algorithms
- Interpretable, trustworthy AI
- Al-enabled data acquisition
- · Data, software, hardware infrastructure

To Tackle Challenges

- Physically consistent predictions for data-driven models
- · Computational costs of process models
- Sparse data, extreme values
- Identifying causality
- Interpretable, trustworthy predictions
- Data discovery, access, synthesis
- Model development and comparison

Programmatic and Cultural Priorities

- Al research centers
- Workforce development
- Codesign infrastructure



- · Common standards, benchmarks
- Seed projects, integrate AI into programs
- AI ethics and policies

To Tackle Challenges

- Interdisciplinary scientific research
- Diverse organizational missions
- Personnel lack training in AI/ML
- Using data, communicating across research domains, organizations
- Data bias, model fairness, explainability of predictions









Highlights Across All Sessions

Science

- AI/ML can accelerate next-generation integrated models to support decision-making that incorporate complex natural and human processes at sufficient resolutions
- Broad consensus on need for deep integration of process-based and ML models (hybrid models)
- Challenges: scaling, sub-grid representation, model calibration/UQ, extreme events, human systems
- Data gaps are vast more observations informed by model needs, AI-ready products
- Results must be robust, explainable, & trustworthy

Data, Software, Infrastructure

- Need benchmark data and model intercomparison approaches
- Computational infrastructure for integration of process & ML models, data assimilation and synthesis
- Use ML to accelerate data-model and model-observation pipelines

Culture

- Workforce development across domain and computational scientists
- Interdisciplinary research centers focused on AI4ESP

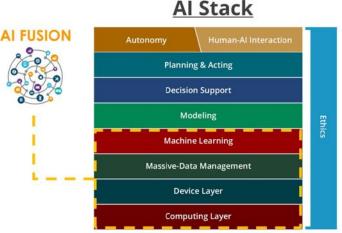




Codesign Is Critical

Codesign advanced computing, software, hybrid ML/physical models, observations and future Earth system modeling capabilities

- Common/consistent language & format
- Merged products (standardization, interoperability)
- Adaptive data & parameter selection
- Computation using large datasets without moving
- Specialized AI/ML code & architecture
- Training and benchmarking datasets and hybrid model design



College of Engineering, Carnegie Mellon University





Infrastructure Investment Is Imperative

- Workforce development
- Multi-agency/institution coordination, cooperation, collaboration
- Codesign, creation, implementation & maintenance
 - Computational resources
 - Training, benchmarking, & combined datasets
 - AI methodology development
 - Interoperable frameworks for data & hybrid modeling
- FAIR/Equitable data & software practices
- Observations covering normal & capturing rare & extreme events
- Adaptive observatories, data assimilation, & modeling



image from technologynetworks.com





Cultural Change Is Compulsory

- Communities excited to work together
 need combined purpose and early success
- Existing & upcoming workforce development
- Common terminology across groups & scales in AI4ESP space
- Transfer learning for different domains & scales
- Achieve & maintain FAIR, equitable data access
- Open science community effort pulling in an ultimately singular direction
- Environmental justice throughout the system



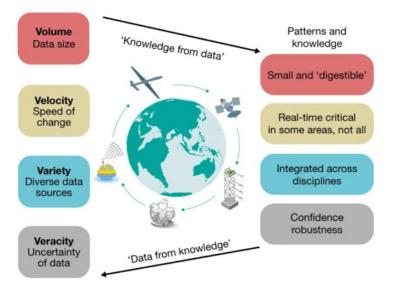
Modular Data Ecosystem to enable data interoperability for AI. Courtesy of Prakash & Serbin





Uncertainty Quantification & Propagation Is Underlying

- Digital twin mindset
- Common understanding of uncertainty
- Defined uncertainty
- Capture beginning with instrument/sensor calibration/operation
- Propagation requires formatting and transfer standards
- Assimilation, parameterization, surrogate, emulator, hybrid modeling

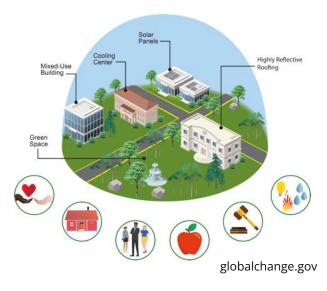


Data challenges in the earth sciences: different data sources, small data / big data challenges, and uncertainty in the data. Figure taken from (Reichstein, M. et al. 2019)



Human System Integration Is Significant

- Inclusion of complex human processes & decisions
- Capture complex feedbacks between all components
- Build decision-relevant process models
- Ethically sensitive data synthesis and gap filling
- Representation of human systems and dynamics in models
- Results must be robust, explainable, & trustworthy
- Results must be shared efficiently (both positive & negative)







THANK YOU



