International Land Model Benchmarking (ILAMB) Project

Forrest M. Hoffman^{1,2}, Nathan Collier¹, David M. Lawrence³, Gretchen Keppel-Aleks⁴, Charles D. Koven⁵, William J. Riley⁵, Mingquan Mu⁶, and James T. Randerson⁶

¹Oak Ridge National Laboratory (ORNL), ²University of Tennessee Knoxville, ³National Center for Atmospheric Research (NCAR), ⁴University of Michigan Ann Arbor, ⁵Lawrence Berkeley National Laboratory (LBNL), and ⁶University of California Irvine

US Global Change Research Program (USGCRP)
Interagency Working Group on Integrated Observations (ObsIWG)

April 9, 2019















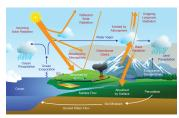




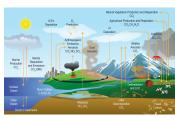
What is ILAMB?

A community coordination activity created to:

- Develop internationally accepted benchmarks for land model performance by drawing upon collaborative expertise
- Promote the use of these benchmarks for model intercomparison
- Strengthen linkages between experimental, remote sensing, and climate modeling communities in the design of new model tests and new measurement programs
- ► Support the design and development of open source benchmarking tools (Luo et al., 2012)



Energy and Water Cycles



Carbon and Biogeochemical Cycles



































- First ILAMB Meeting was held in Exeter, UK, on June 22–24, 2009.
- Second ILAMB Meeting was held in Irvine, CA, USA, on January 24–26, 2011.
 - ~45 researchers participated from the United States, Canada, the United Kingdom, the Netherlands, France, Germany, Switzerland, China, Japan, and Australia.
 - ► Initial focus on CMIP5 models
 - Developed methodology for model-data comparison and baseline standard for performance of land model process representations (Luo et al., 2012).



















General Benchmarking Procedure

Model aspects to be evaluated Parameter **Process** State variables Biophysics Rate variables Hydrology Responses Biogeochemistry Feedback · Vegetation dynamics



Model improvement

- · Structure
- Parameter
- · Initial condition
- · Input variables

Benchmarks

- Observations · Experimental results
- · Data-model products
- · Relationship and patterns
- Temporal scale Spatial cover
- · Error structure



Metrics of performance skills

To determine model's

- Acceptability
- Ranking
- · Strength and deficiency

(Luo et al., 2012)













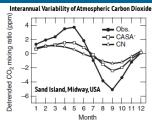




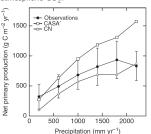


What is a Benchmark?

- A benchmark is a quantitative test of model function achieved through comparison of model results with observational data.
- Acceptable performance on benchmarks is a necessary but not sufficient condition for a fully functioning model.
- Functional benchmarks offer tests of model responses to forcings and yield insights into ecosystem processes.
- Effective benchmarks must draw upon a broad set of independent observations to evaluate model performance on multiple temporal and spatial scales.



Models often fail to capture the amplitude of the seasonal cycle of atmospheric ${\rm CO}_2.$



Models may reproduce correct responses over only a limited range of forcing variables.

(Randerson et al., 2009)

















Why Benchmark?

- ► To demonstrate model improvements in representation of coupled climate and biogeochemical cycles
- ► To quantitatively diagnose impacts of model development in related fields on carbon cycle processes
- ► To guide synthesis efforts, such as the Intergovernmental Panel on Climate Change (IPCC), in assessing model fidelity
- ► To increase scrutiny of key datasets used for model evaluation
- ► To identify gaps in existing observations needed for model validation
- ► To accelerate incorporation of new measurements for rapid and widespread use in model assessment
- ► To offer a quantitative, application-specific set of criteria for participation in model intercomparison projects (MIPs)
- ► To inform a model weighting system for multi-model estimates of future changes in the carbon cycle











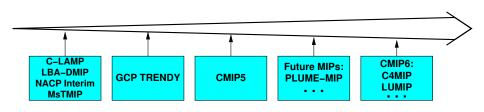








An Open Source Benchmarking Software System



- ► Human capital costs of making rigorous model—data comparisons is considerable and constrains the scope of individual MIPs.
- ▶ Many MIPs spend resources "reinventing the wheel" in terms of variable naming conventions, model simulation protocols, and analysis software.
- ▶ Need for ILAMB: Each new MIP has access to the model—data comparison modules from past MIPs through ILAMB (e.g., MIPs use one common modular software system). Standardized international naming conventions also increases MIP efficiency.



















What is ILAMB Now?

- ► Community: global group of modelers and scientists enthusiastic about benchmarking
- ▶ Datasets: curated collection of datasets formatted for easy comparison
- Methods: innovative assembly of techniques for benchmarking models
- Software: open-source python package which you can use or tailor
- ▶ Results: catalog of comparisons which you can access and peruse





















Current Status of the ILAMB Packages

- ► ILAMBv1 released at 2015 AGU Town Hall, doi:10.18139/ILAMB.v001.00/1251597
- ► ILAMBv2 released at 2016 ILAMB Workshop, doi:10.18139/ILAMB.v002.00/1251621
- Used routinely for E3SM and CESM evaluation during development























ILAMBv2 Diagnostics Package

Current variables:

Aboveground live biomass (Contiguous US, Pan Tropical Forest), Burned area (GFED3), CO₂ (NOAA GMD, Mauna Loa), Gross primary production (Fluxnet, MTE), Leaf area index (AVHRR, MODIS), Global net land flux (GCP, Khatiwala/Hoffman), Net ecosystem exchange (Fluxnet, GBA), Ecosystem Respiration (Fluxnet, GBA), Soil C (HWSD, NCSCDv2), Evapotranspiration (GLEAM, MODIS), Latent heat (Fluxnet, MTE), Soil moisture (ESA), Terrestrial water storage anomaly (GRACE), Albedo (CERES, GEWEX, MODIS), Surface up SW/LW radiation (CERES, GEWEX.SRB, WRMC.BSRN), Sensible heat (Fluxnet, GBA), Surface air temperature (CRU, Fluxnet), Precipitation (Fluxnet, GPCC, GPCP2), Surface down SW/LW radiation (Fluxnet, CERES, GEWEX.SRB, WRMC.BSRN),

- Graphics and scoring systems:
 - Annual mean, Bias, RMSE, seasonal cycle, spatial distribution, interannual coeff. of variation and variability, long-term trend scores
 - Global maps, variable to variable, and time series comparisons
- ➤ Software:
 Freely distributed, designed to be user friendly and to enable easy addition of new variables









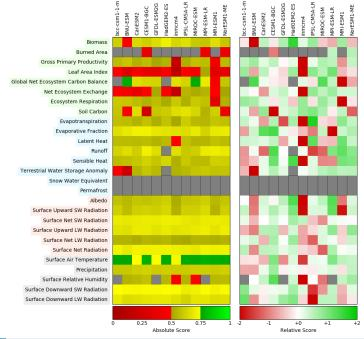






























Terrestrial Water Storage Anomaly

RUBISCO

Argonne*

0.46

BROOKHAVEN

0.19

mari

0.55

Los Alamos

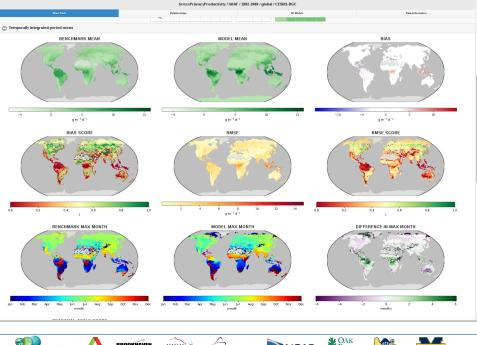
0.59

NCAR

0.55

≇OAK RIDGE 0.53

0.55











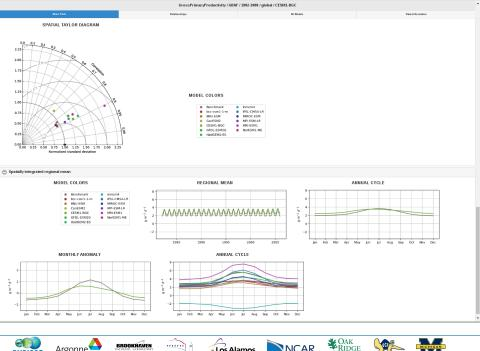




















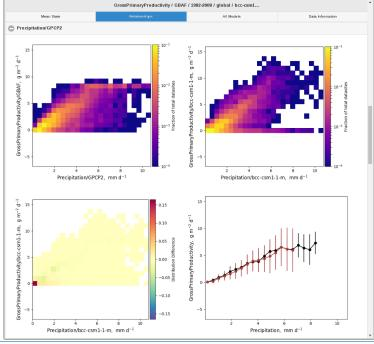




























Dataset Weighting Rubric

Score	Certainty of data	Scale appropriateness and	Overall important of
		coverage	constraint or process
1	No uncertainty, significant methodological issues affecting quality	Site level observations with limited space/time coverage	Observations that have limited influence on the targeted Earth system dynamics
2	No uncertainty, some methodological issues affecting quality	Partial regional coverage, up to 1 year	Observations have direct influence on the targeted Earth system dynamics
3	No uncertainty, methodology has some peer review	Regional coverage, at least 1 year	Observations useful to constrain processes that contribute to the targeted Earth system dynamics
4	Qualitative uncertainty, methodology accepted	Important regional coverage, at least 1 year	Observations well-suited to constrain important processes
5	Well-defined and relatively low uncertainty	Global scale spanning multiple years	Observations well-suited for discriminating critical processes among models



















What is in the Overall Score?

$$S_{overall} = \frac{S_{bias} + 2S_{rmse} + S_{phase} + S_{iav} + S_{dist}}{1 + 2 + 1 + 1 + 1}$$

Scores are based on the:

- ► S_{bias} normalized bias
- ► S_{rmse} normalized central RMSE
- S_{phase} timing of the maximum of the annual cycle
- $ightharpoonup S_{iav}$ interannual variability
- $ightharpoonup S_{dist}$ spatial distribution of the period mean











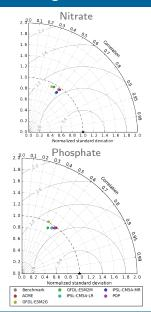


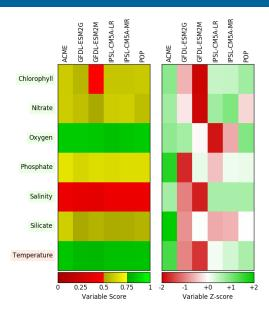






Extending ILAMB for Ocean Model Evaluation























3rd Workshop, Washington, DC, USA, May 16-18, 2016


Overarching Workshop Goals

Engage the research community in defining scientific priorities for

- Design of new metrics for model benchmarking
- Model Intercomparison Project (MIP) evaluation needs
- Model development, testbeds, and workflow practices
- Observational data sets and needed measurements

Workshop Attendance

- 60+ participants from Australia, Japan, China, Germany, Sweden, Netherlands, UK, and US
- ▶ 10 modeling centers represented
- ightharpoonup \sim 25 online attendees at any time















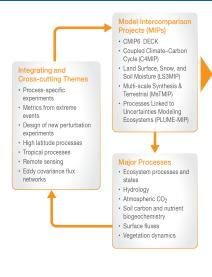








2016 ILAMB Workshop Synthesis



Benchmarking Approaches

- · Statistical comparisons (bias, RMSE, etc.)
- Functional response or variable-to-variable
 Emergent constraints
- Emergent
- Reduced complexity models & traceability
- · Formal uncertainty quantification
- · Meta-analyses of perturbation experiments

Benchmarking Challenges and Priorities

- Develop super site benchmarks integrated with AmeriFlux and FLUXNET
- Create benchmarks for soil carbon turnover and vertical distribution and transport
- Develop benchmark metrics for extreme event statistics and response of ecosystems
- Synthesize data for vegetation recruitment, growth, mortality, and canopy structure
- Create benchmarks focused on critical high latitude and tropical forest ecosystems
- Leverage observational projects and create a roadmap for remote sensing methods

Enabling Capabilities

- · Model development and new output variables
- · Land model testbeds (LMTs)
- · Field measurements and monitoring activities
- Perturbation experiments and lab studies
- · Observational data archives and repositories
- · Computational resources and infrastructure



- Process understanding
 Quantified feedbacks
 - Juantified feedback
- Reduced uncertainties
- · Improved model























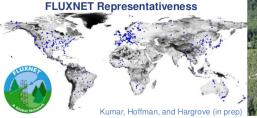
Benchmarking Challenges and Priorities

- ► Super site benchmarks for AmeriFlux and FLUXNET
- ▶ Benchmarks for soil carbon turnover, distribution, transport
- ► Metrics for extreme events & response of ecosystems
- ▶ Data for vegetation recruitment, growth, mortality, phenology, canopy structure
- ► Benchmarks for critical **high latitude & tropical ecosystems**
- ► Leverage field projects & remote sensing methods





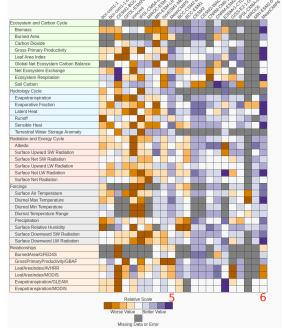






CMIP5 vs. CMIP6

- ► The CMIP6 suite of land models (right) has improved over the CMIP5 suite of land models.
- The multi-model mean outperforms any single model for each suite of models.
- The multi-model mean CMIP6 land model is the "best" model overall.





















Future ILAMB Development and Application

- ► ILAMBv1 and ILAMBv2 were applied to:
 - CMIP5 Historical and esmHistorical simulations
 - ► Model development of the Community Land Model (CLM)
 - ► E3SM Land Model (ELM) evaluation of BGC approaches
- Within U.S. Department of Energy projects:
 - ▶ NGEE Arctic, NGEE Tropics, and SPRUCE are adopting the framework for evaluating process parameterizations & integrating field observations
 - ► E3SM uses it for evaluation of new land model features
 - RUBISCO is developing the framework and benchmarking MIPs
- Ongoing projects: TRENDY, MsTMIP, CMIP6
- Others are using and contributing to ILAMB:
 - ► NASA-funded Permafrost Benchmarking System
 - In-house model evaluation at various modeling centers

Collier, Nathan, Forrest M. Hoffman, David M. Lawrence, Gretchen Keppel-Aleks, Charles D. Koven, William J. Riley, Mingquan Mu, and James T. Randerson (2018), The International Land Model Benchmarking (ILAMB) System: Design, Theory, and Implementation, *J. Adv. Model. Earth Syst.*, 10(11):2731–2754, doi:10.1029/2018MS001354.



















Important Links

Open source git repository

https://bitbucket.org/ncollier/ilamb

► CLM (4/4.5/5)

https://www.ilamb.org/CLM/

► CMIP5

https://www.ilamb.org/CMIP5/esmHistorical/

► IOMB (Ocean benchmarking)

https://www.ilamb.org/IOMB/



















Acknowledgements





Office of Science

This research was supported through the Reducing Uncertainties in Biogeochemical Interactions through Synthesis and Computation Scientific Focus Area (RUBISCO SFA), which is sponsored by the Regional and Global Model Analysis (RGMA) Program in the Climate and Environmental Sciences Division (CESD) of the Office of Biological and Environmental Research (BER) in the U. S. Department of Energy Office of Science. Oak Ridge National Laboratory (ORNL) is managed by UT-Battelle, LLC, for the U. S. Department of Energy under Contract No. DE-AC05-00OR22725. The National Center for Atmospheric Research (NCAR) is managed by the University Corporation for Atmospheric Research (UCAR) on behalf of the National Science Foundation (NSF). Lawrence Berkeley National Laboratory (LBNL) is managed and operated by the Regents of the University of California under Contract No. DE-AC02-05CH11231.



















References

- N. Collier, F. M. Hoffman, D. M. Lawrence, G. Keppel-Aleks, C. D. Koven, W. J. Riley, M. Mu, and J. T. Randerson. The International Land Model Benchmarking (ILAMB) system: Design, theory, and implementation. J. Adv. Model. Earth Syst., 10(11):2731–2754, Nov. 2018. doi: 10.1029/2018MS001354.
- F. M. Hoffman, C. D. Koven, G. Keppel-Aleks, D. M. Lawrence, W. J. Riley, J. T. Randerson, A. Ahlström, G. Abramowitz, D. D. Baldocchi, M. J. Best, B. Bond-Lamberty, M. G. De Kauwe, A. S. Denning, A. Desai, V. Eyring, J. B. Fisher, R. A. Fisher, P. J. Gleckler, M. Huang, G. Hugelius, A. K. Jain, N. Y. Kiang, H. Kim, R. D. Koster, S. V. Kumar, H. Li, Y. Luo, J. Mao, N. G. McDowell, U. Mishra, P. R. Moorcroft, G. S. H. Pau, D. M. Ricciuto, K. Schaefer, C. R. Schwalm, S. P. Serbin, E. Shevliakova, A. G. Slater, J. Tang, M. Williams, J. Xia, C. Xu, R. Joseph, and D. Koch. International Land Model Benchmarking (ILAMB) 2016 workshop report. Technical Report DOE/SC-0186, U.S. Department of Energy, Office of Science, Germantown, Maryland, USA, Apr. 2017.
- Y. Q. Luo, J. T. Randerson, G. Abramowitz, C. Bacour, E. Blyth, N. Carvalhais, P. Ciais, D. Dalmonech, J. B. Fisher, R. Fisher, P. Friedlingstein, K. Hibbard, F. Hoffman, D. Huntzinger, C. D. Jones, C. Koven, D. Lawrence, D. J. Li, M. Mahecha, S. L. Niu, R. Norby, S. L. Piao, X. Qi, P. Peylin, I. C. Prentice, W. Riley, M. Reichstein, C. Schwalm, Y. P. Wang, J. Y. Xia, S. Zaehle, and X. H. Zhou. A framework for benchmarking land models. *Biogeosci.*, 9(10):3857–3874, Oct. 2012. doi: 10.5194/bg-9-3857-2012.
- J. T. Randerson, F. M. Hoffman, P. E. Thornton, N. M. Mahowald, K. Lindsay, Y.-H. Lee, C. D. Nevison, S. C. Doney, G. Bonan, R. Stöckli, C. Covey, S. W. Running, and I. Y. Fung. Systematic assessment of terrestrial biogeochemistry in coupled climate-carbon models. *Global Change Biol.*, 15(9):2462–2484, Sept. 2009. doi: 10.1111/j.1365-2486.2009.01912.x.

















